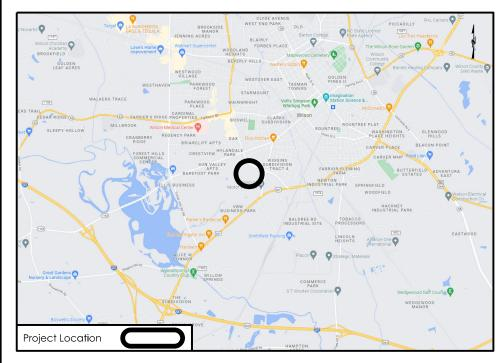
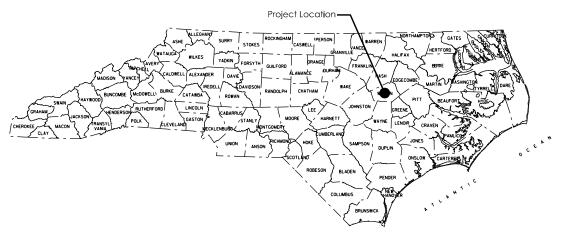


HIGHWAY LANDSCAPE DEVELOPMENT PROJECT



T.I.P. #	STATE PROJECT W.B.S.# SHEET		SHEET # TOTAL
	44601.04	L1	9
FED. PROJ. #	DESCRIPTION		DIVISION
4SP.10981.14	Enhancement		4





Summary of Quantities 2 Year Establishment

DES	SEC	QTY	UNIT	KEY	BOTANICAL NAME	COMMON NAME	FURNISH	REMARKS	A.S.N.S.
_					Shrubs				
-					Shrubs				
\exists	1670	33	ea	DC	Distylium 'PIIDIST-V'	Cinnamon Girl® Distylium	15-18"; #3	2.5' O.C.	5.4
_	1670	25	ea	RP	Rosa 'Meiggili'	Peach Drift® Rose	12-15"; #3	2' O.C.	3.2
+	10/0		- cu	- 111	Nosu Weiggin	reach blue Nose	12 13 , 113	2 0.0.	3.2
					Grasses/Groundcovers/Perennials				
\neg									
ı	1670	103	еа	LV	Liriope muscari 'Variegata'	Variegated Lily Turf	6-12"; #1 Cont.	1' O.C.	13.3
L	1670	75	sy	ТВ	Cynodon dactylon x C. transvaalensis	TifTuf Bermudagrass	Sod	Tight Seams	n/a
					Other Vegetation Costs				
	1670	39	sy		Existing Plant Bed Removal				
_	1670	24	еа		Monthly Establishment				
L	1670	17	cy		Mulch for Planting (Establishment Year 1)			Depth of 4"	
L	1670	8	cy		Mulch for Planting (Establishment Year 2)			Depth of 2"	
L	1670	157	sy		Pre emergence Herbicidal Treatment				
L	1670	157	sy		Post emergence Herbicidal Treatment				
L	1670	3	m/g		Water for Planting (Establishment Year 1)				
L	1670	2	m/g		Water for Planting (Establishment Year 2)				
_					Other Construction Costs				
_									
L	848	36	sy		4" Concrete Sidewalk				
L	SP	1	ea		Aluminum Cast Memorial Plaque & Stand				
L	SP	1	LS		Aluminum Handrails				
L	SP	2	ea		Bench				
L	SP	235	sf		Brick Pavers				
L	SP	1	LS		Demolition				
L	SP	13.5	cy		Fill Soil				
L	SP	1	еа		Flagpole (30'; Aluminum)				
L	SP	1	LS		Flagpole Lighting Installation				
L	SP	25	еа		Granite Pavers				
L	SP	12	еа		Granite Pavers (Engraved)				
L	SP	1	LS		Landscape Grading				
L	SP	28	cy		Topsoil				
П									

CONVENTIONAL SYMBOLS

County Line	
City or Town Line	
Exist. Right of Way Line Marker	
Prop. Right of Way Line Marker	_
(By Others)	
Prop Right of Way Line Marker	
(By Contract)	
Exist. Control of Access Line	
Prop. Control of Access Line	
Property Line	
Easement Line	
Slope Stake Line	
Exist. Fence.	
Prop. Woven Wire Fence	· 0 0 0 0
Prop. Chain Link Fence	
Exist. Road	
Prop. Road.	
Guardrail	
Survey Line	
Denotes Line Equality	
Bridge	
Culvert	=
Railroad	
Woods	
Exist. Telephone Pole	
Prop. Telephone Pole	
Tower Pole and Line	
Exiat. Power Pole	_
Prop. Power Pole.	· .
Sanitary Sewer Line	
Water Line	· — — — — — —
Gas Line	→ GAS →
Picnic Shelter	
Regeneration	
Referestation	XXXXX

INDEX OF L SHEETS:

- L 1.0 Title Sheet
- L 2.0 Demolition Plan
- L 3.0 Planting Plan
- L 4.0 Section Elevations
- L 5.0 Planting Details L 6.0 - L 9.0 - Hardscape Details

PREPARED BY: K. Cooper DATE: 5/16/2023

REVISIONS

DATE	DESCRIPTION

2014 American Standard for Nursery Stock



NOTES:

- Existing conditions shown on the plans are based on survey information and roadway plans, actual site conditions may vary.
- Prior to any demolition or work taking place, the contractor shall locate and verify all utility lines and structures within the construction areas (water, sewer, gas, electrical, etc.)
- The contractor shall take the necessary precautions to prevent damage of adjacent plant material, facilities, and structures to remain. The contractor shall restore disturbed areas to their original condition and to the satisfaction of the Division Roadside Environmental Engineer.
- The utilities shown on the plans are approximate locations. The contractor shall locate and protect in place all existing utilities before digging occurs and major construction begins.
- Demolition, removal, and disposal of items from the site must be completely in accordance with the law. The contractor is responsible for making a site visit to determine and verify all demolition requirements prior to bidding.
- The contractor shall verify all conditions and dimensions at the job site prior to construction, and if discrepancies are found, notify the Division Roadside Environmental Engineer for clarification.

STATE OF NORTH CAROLINA DEPARTMENT OF TRANSPORTATION LOCATION: Division 4 Office in Wilson

TYPE of WORK: Enhancement

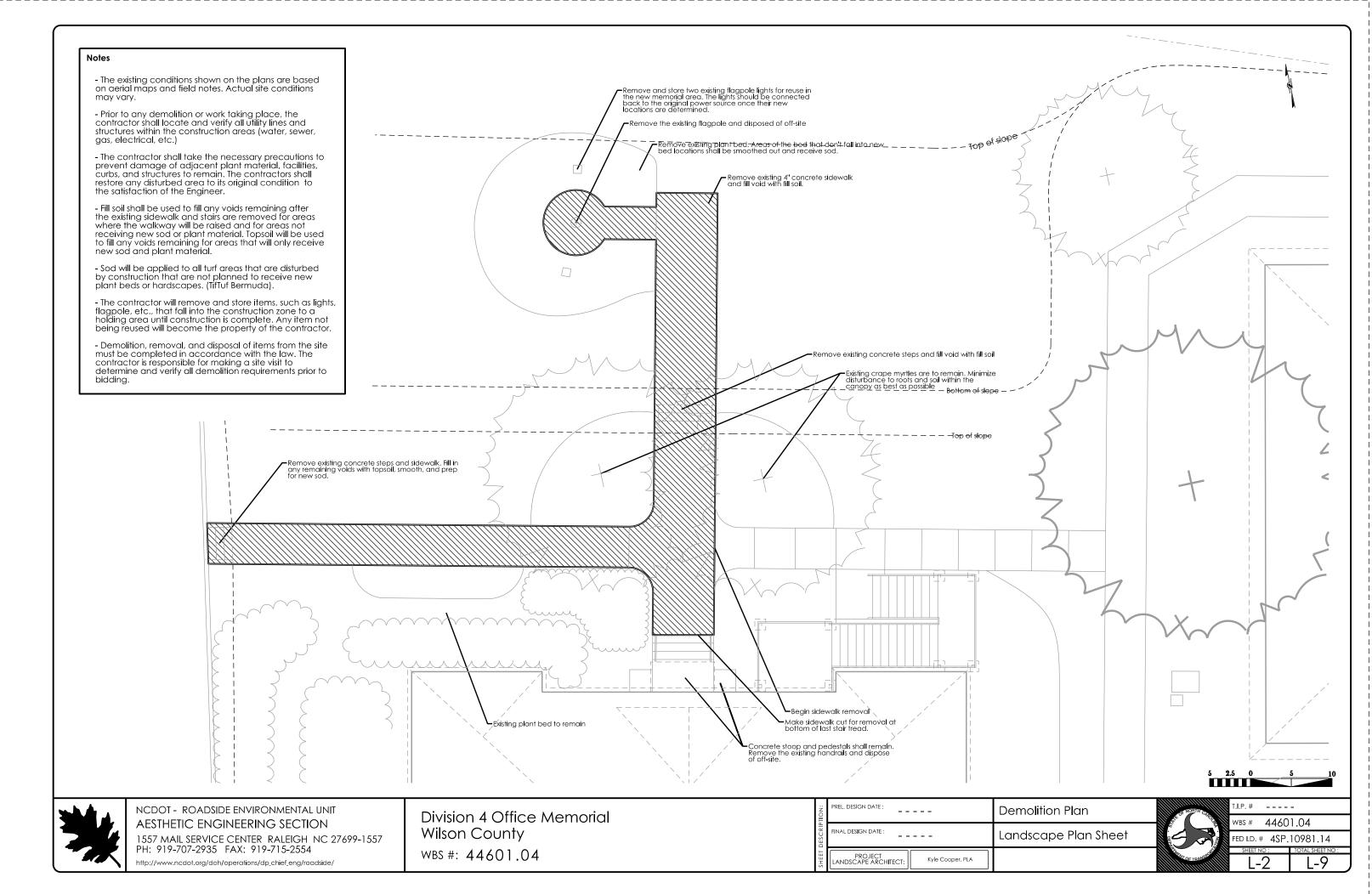
* m/g - 1,000 Gallons

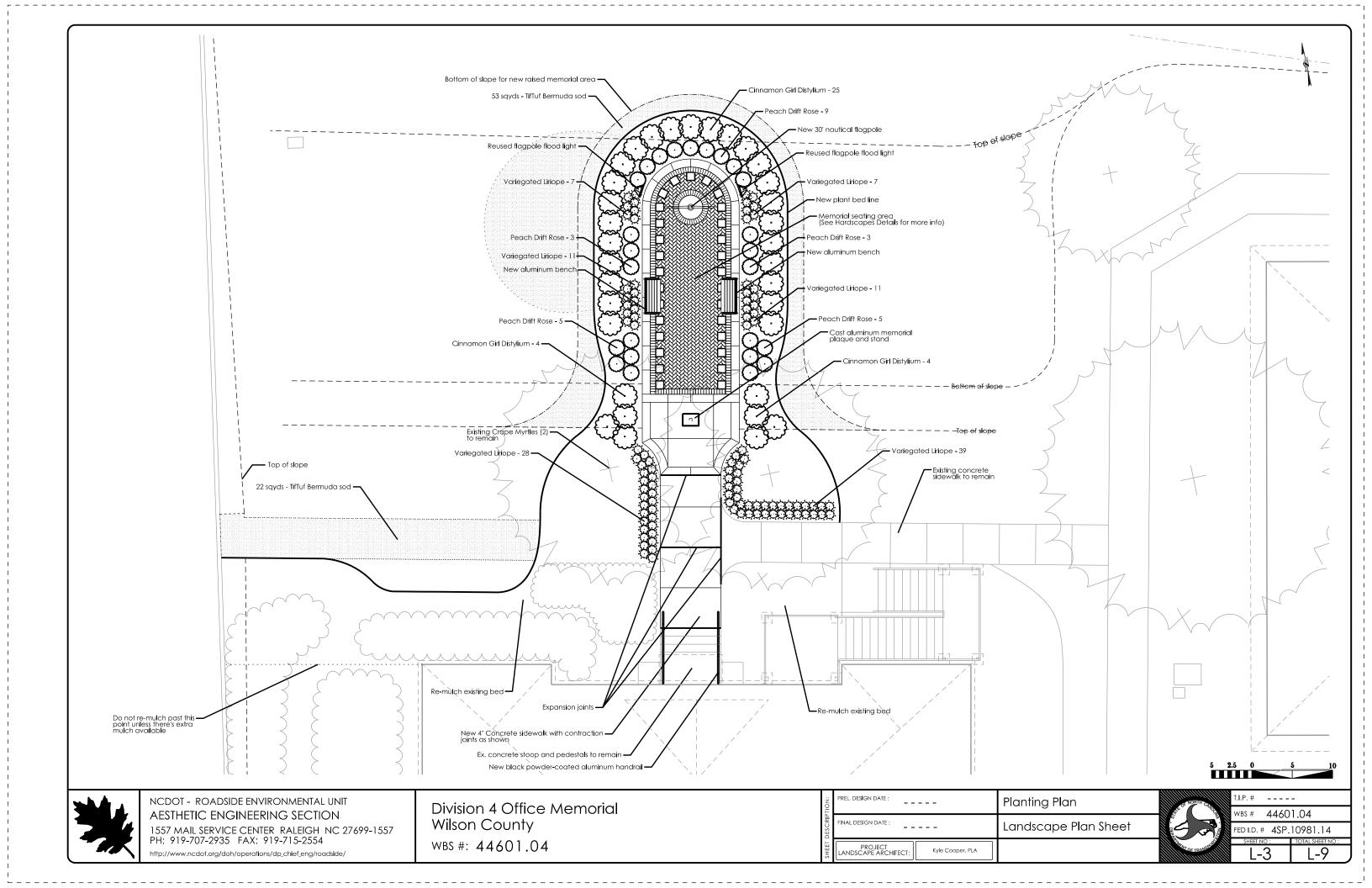
COUNTY: Wilson

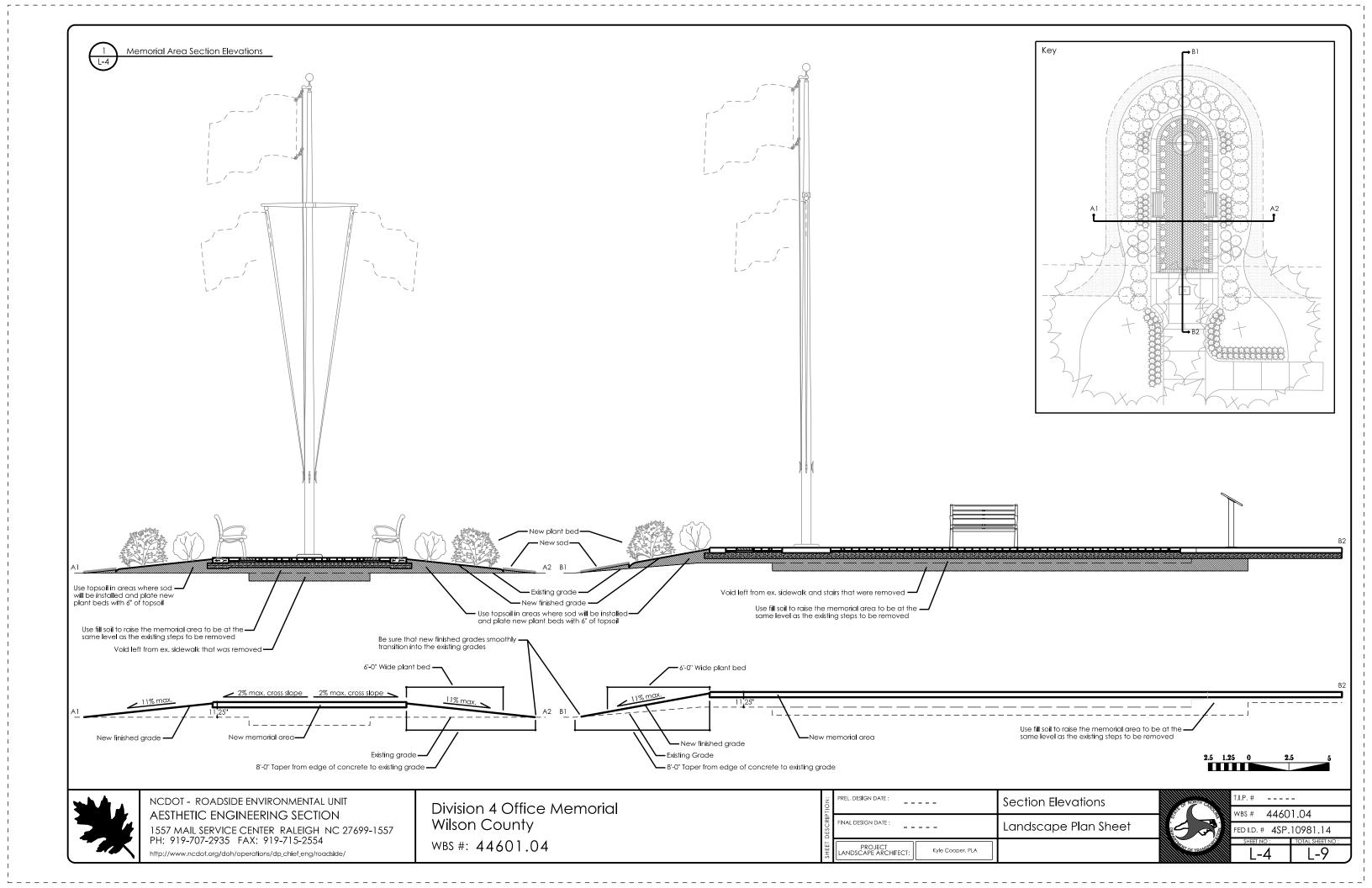
2018 NCDOT STANDARD SPECIFICATIONS

PREPARED IN THE OFFICE OF:

NCDOT- ROADSIDE ENVIRONMENTAL UNIT AESTHETIC ENGINEERING SECTION 1557 MAIL SERVICE CENTER RALEIGH NC 27699 919-707-2920







NOTES:



SCHEDULE FOR PLANT HOLE SIZE: PLANT HOLE WIDTH (X) TO BE TWICE THE ROOT BALL SIZE OR CONTAINER DIAMETER.



SEE STANDARD SPECIFICATIONS FOR PLANT BED FUMIGATION AND HERBICIDAL



APPLY FERTILIZER AT PLANTING TIME IN THE FORM OF A SLOW RELEASE PELLET OR TABLET. APPLY AT RATE RECOMMENDED BY MANUFACTURER BOTH RATE AND FORMULATION MUST BE APPROVED BY FIELD ENGINEER PRIOR TO APPLICATION.



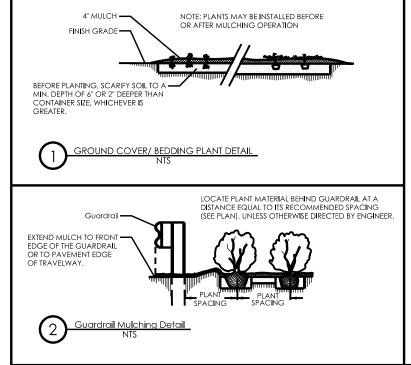
REMOVE TOP 1#3 OF WIRE BASKET AND FOLD BURLAP BACK FROM TOP OF ROOT BALL BEFORE BACKFILLING IS COMPLETE.

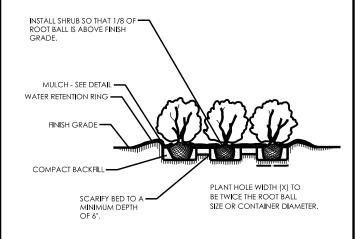


ALL PRUNING TO FOLLOW STANDARD ARBORICULTURAL PRACTICES AS SPECIFIED BY INTERNATIONAL SOCIETY OF ARBORICULTURE.

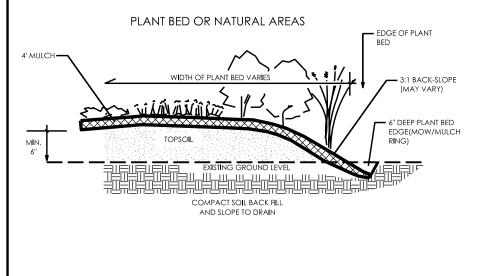


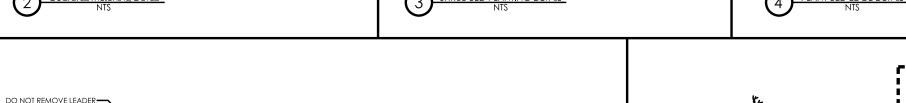
DO NOT ATTEMPT TO STRAIGHTEN A TREE THAT HAS BEEN PLANTED AT AN ANGLE WITH THE USE OF STAKING OR GUYING. DIG TREE AND REPLANT TO UPRIGHT

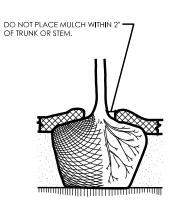




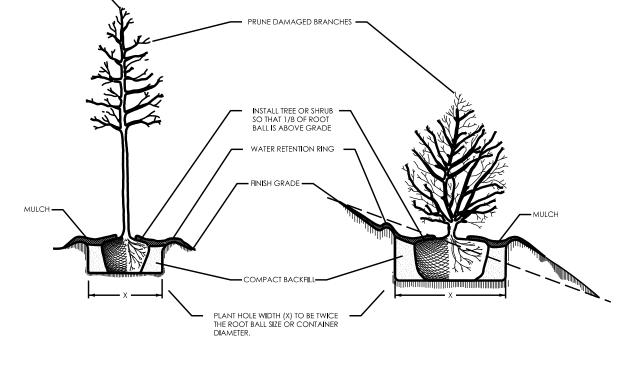


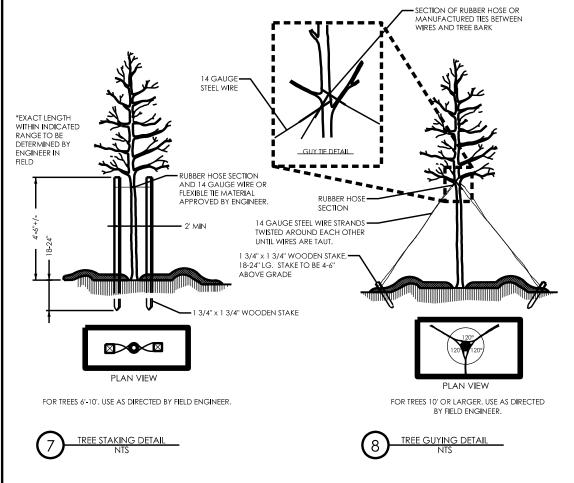














NCDOT - ROADSIDE ENVIRONMENTAL UNIT AESTHETIC ENGINEERING SECTION 1557 MAIL SERVICE CENTER RALEIGH NC 27699-1557 PH: 919-707-2935 FAX: 919-715-2554

http://www.ncdot.org/doh/operations/dp_chief_eng/roadside/

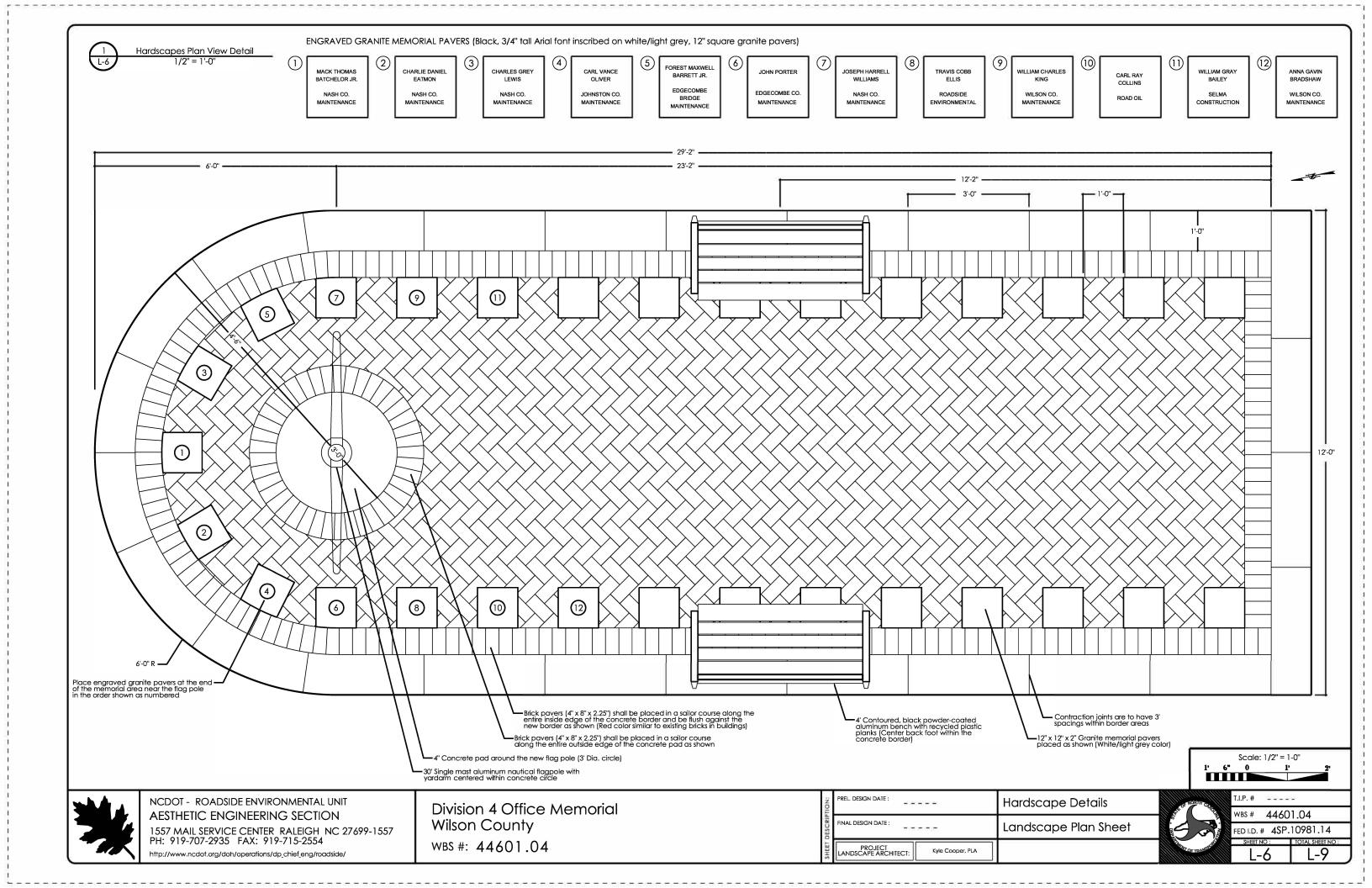
TREE OR SHRUB PLANTING DETAIL

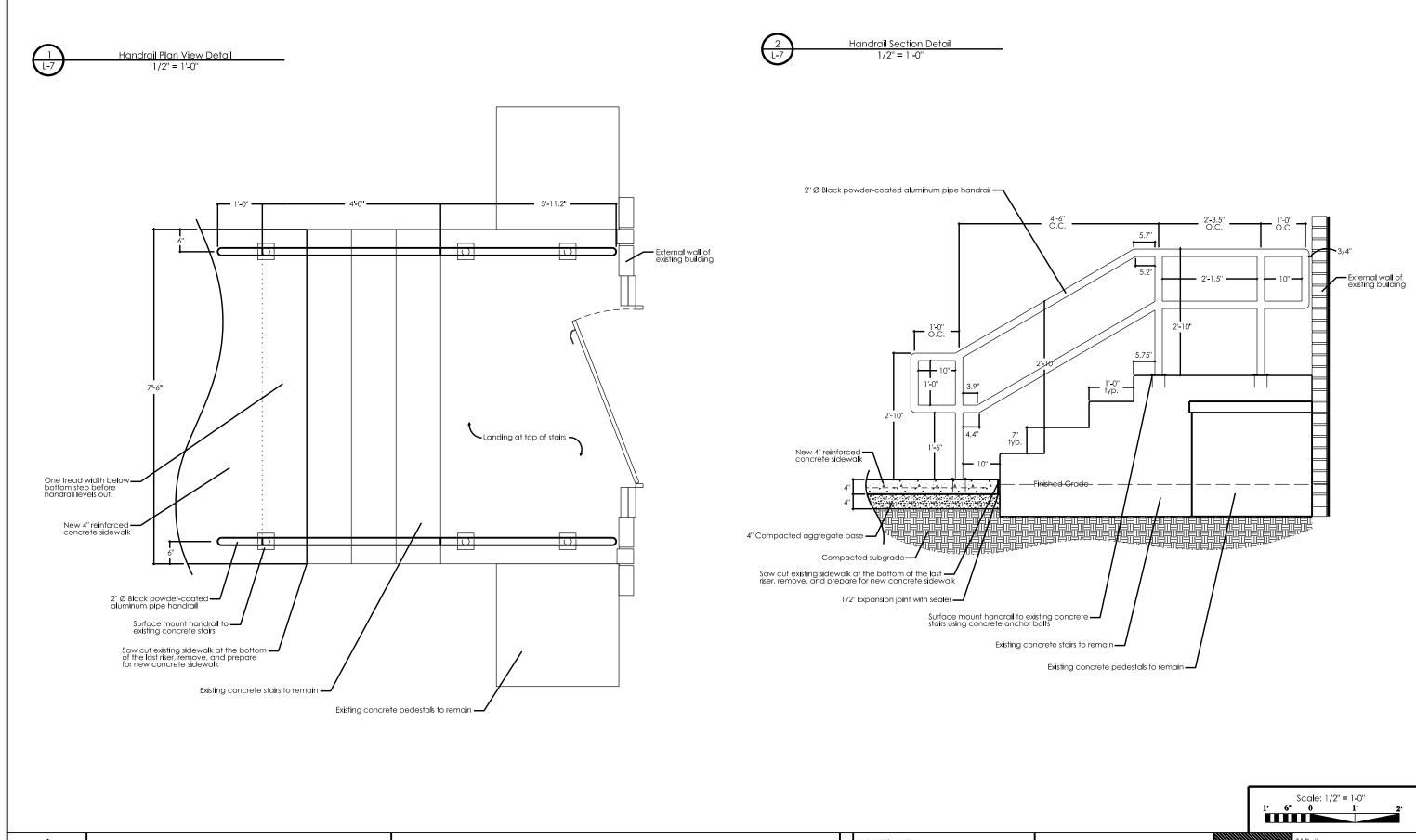
Wilson County WBS #: 44601.04

Division 4 Office Memorial

SHEET DESCRIPTION:	N 0 I	PREL. DESIGN DATE :		Planting Details		
	SCR	FINAL DESIGN DATE :		Landscape Plan Sheet		AS . DEPA
	빂	PROJECT Kyle Cooper, PLA				

E OF NORTH CAROLE	T.I.P. #	-
Fr. Tropp	WBS # 4460	1.04
	FED I.D. # 4SP.	10981.14
	SHEET NO:	TOTAL SHEET NO:
OFTRANS	L-5	L-9







NCDOT - ROADSIDE ENVIRONMENTAL UNIT AESTHETIC ENGINEERING SECTION 1557 MAIL SERVICE CENTER RALEIGH NC 27699-1557 PH: 919-707-2935 FAX: 919-715-2554

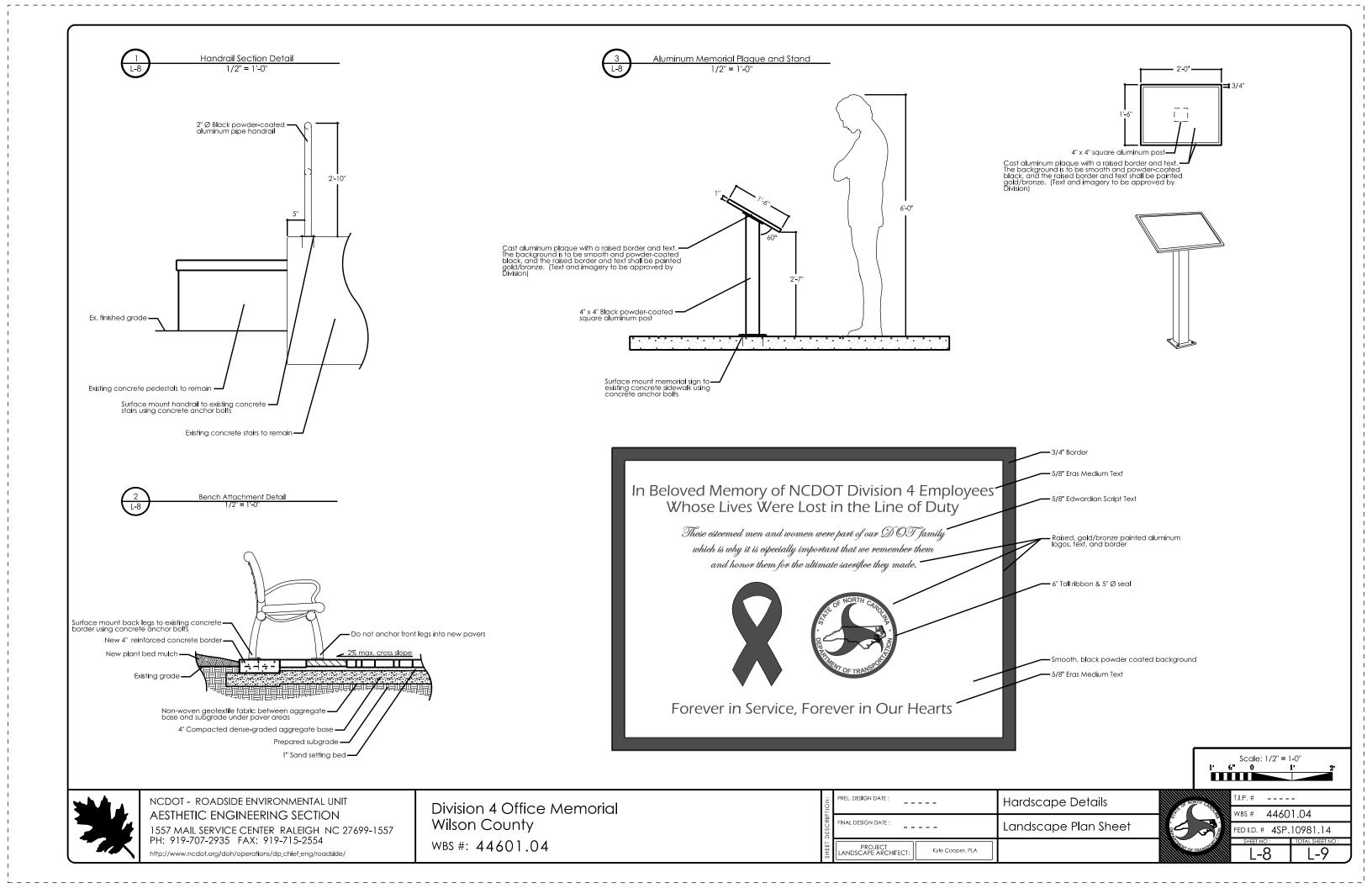
http://www.ncdot.org/doh/operations/dp_chief_eng/roadside/

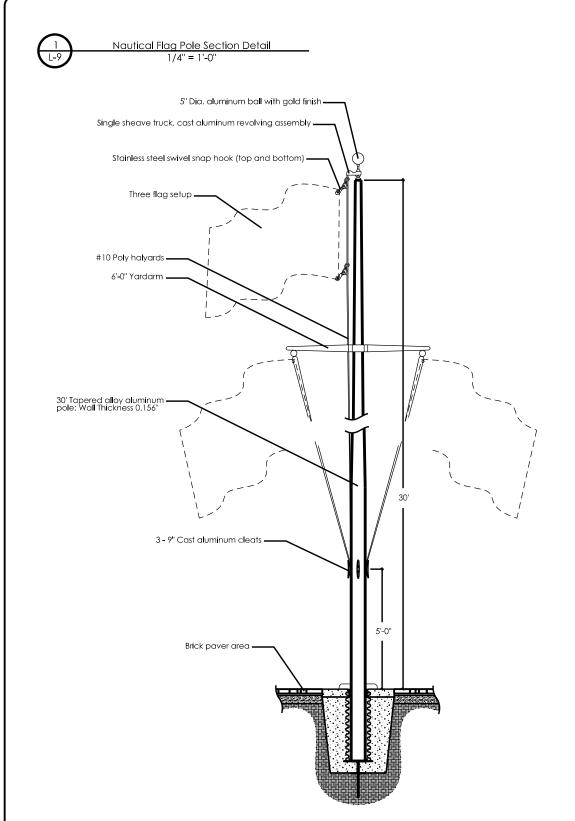
Wilson County
WBS #: 44601.04

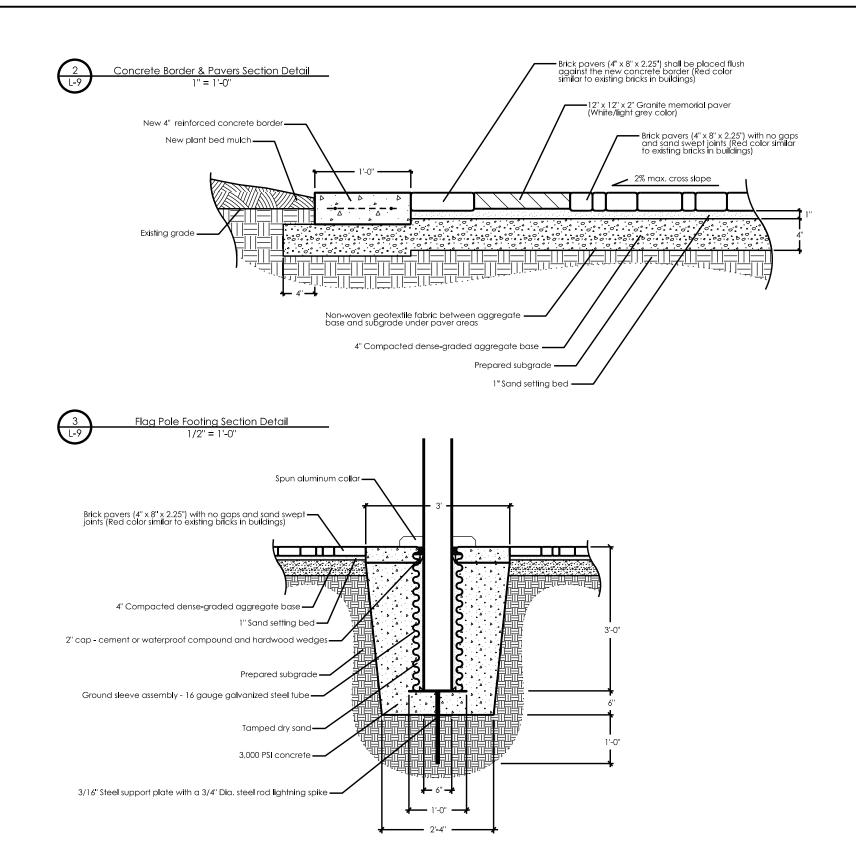
Division 4 Office Memorial

	DESCRIPTION:	PREL. DESIGN DATE :		Hardscape Details
		FINAL DESIGN DATE :		Landscape Plan Sheet
	SHEET	PROJECT LANDSCAPE ARCHITECT:	Kyle Cooper, PLA	











NCDOT - ROADSIDE ENVIRONMENTAL UNIT AESTHETIC ENGINEERING SECTION 1557 MAIL SERVICE CENTER RALEGE NC 27699-1557

PH: 919-707-2935 FAX: 919-715-2554

http://www.ncdot.org/doh/operations/dp_chief_eng/roadside/

Division 4 Office Memorial Wilson County

WBS #: 44601.04



Scale: 1/4" = 1-0"



Scale: 1" = 1-0"

Scale: 1/2" = 1-0"